

OFFICE OF THE LIEUTENANT GOVERNOR

CERTIFICATE OF ANNEXATION

I, Deidre M. Henderson, Lieutenant Governor of the State of Utah, hereby certify that there has been filed in my office a notice of annexation known as the PATRICK SMITH AREA ANNEXATION INTO DELTA CITY, located in DELTA CITY, dated OCTOBER 17, 2023, complying with Section §10-2-425, Utah Code Annotated, 1953, as amended.

Now, therefore, notice is hereby given to all whom it may concern that the attached is a true and correct copy of the notice of annexation, referred to above, on file with the Office of the Lieutenant Governor pertaining to the PATRICK SMITH AREA ANNEXATION INTO DELTA CITY, located in MILLARD COUNTY, State of Utah.

OF THE STATE OF TH

IN TESTIMONY WHEREOF, I have hereunto set my hand, and affixed the Great Seal of the State of Utah this 1st day of December, 2023 at Salt Lake City, Utah.

DEIDRE M. HENDERSON Lieutenant Governor



Delta City 76 N 200 W Delta, UT 84624 435-864-2759 www.delta.utah.gov

October 17, 2023

Lieutenant Governor Deidre Henderson Utah Lieutenant Governor's Office Utah State Capitol Complex, Suite 220 PO BOX 142325 Salt Lake City, UT 84114

RE: Delta City 1185 North Highway 6 Annexation

Dear Lieutenant Governor Henderson:

I certify to you that the requirements of Utah Code Annotated (1953), as amended, § 10-2-425 have been met regarding the parties who brought forth approximately 16.372 acres of ground for annexation into Delta City as described in the enacting ordinance and shown in the accompanying electronic map. We are seeking a certificate of annexation from the Lieutenant Governor's Office.

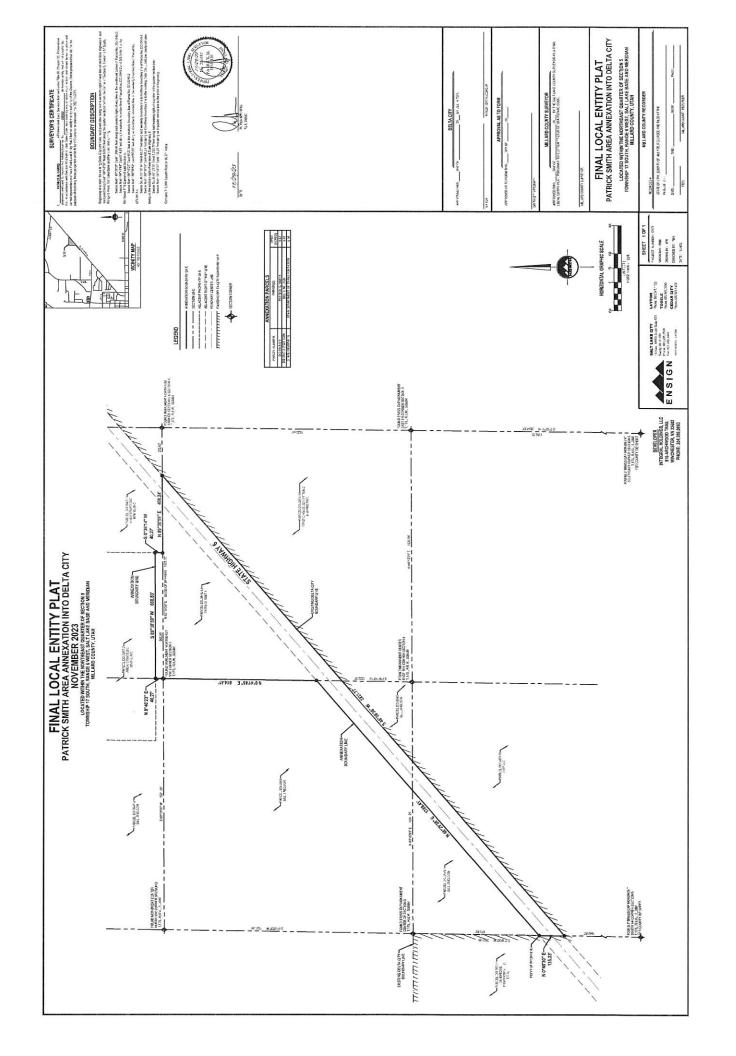
Please find accompanying herewith the enacting Delta City Ordinance No. 23-301 adopted at a regular City Council Meeting on Wednesday, September 20, 2023; along with my certification of passage.

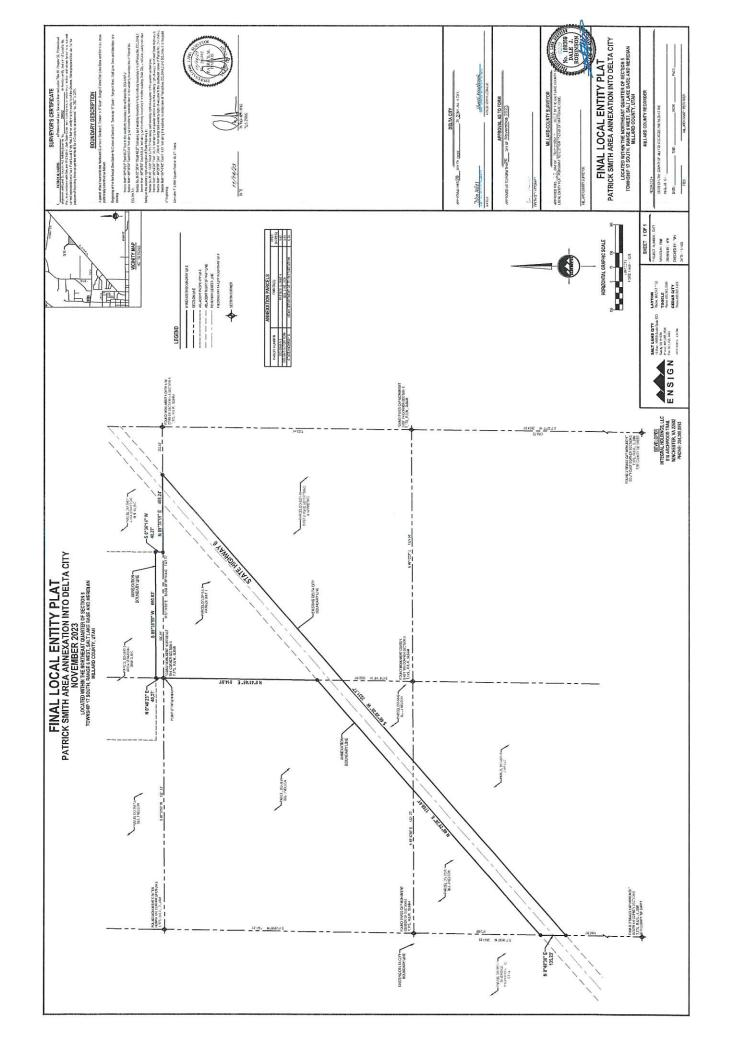
Should your office need anything else, please feel free to contact me and I will be happy to help.

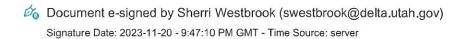
Respectfully,

Sherri Westbrook Delta City Recorder

Enclosures







Agreement completed. 2023-11-20 - 9:47:10 PM GMT Delta City 76 N 200 W Delta UT 84624-9440 435.864.2759 delta.utah.gov



STATE OF UTAH)	
)	SS.
CITY OF DELTA)	

I, SHERRI WESTBROOK, as the duly appointed, sworn and acting Delta City Recorder, do hereby certify that the attached, numbered as City of Delta Ordinance Number 23-301 was duly adopted by the necessary quorum of the Delta City Council on September 20, 2023.

IN WITNESS WHEREOF, I have hereunto subscribed my official signature and impressed hereon the corporate seal of said City.

SHERRI WESTBROOK Delta City Recorder



Delta City

ORDINANCE

NUMBER 23-301

AN ORDINANCE ANNEXING REAL PROPERTY NORTH OF EXISTING DELTA CITY AND CONSISTING OF APPROXIMATLEY 16.372 ACRES.

The City Council of the City of Delta, Utah (referred to herein as the "City Council"), recites the following as the basis for enacting this Ordinance:

- A. The owner of property north of existing Delta City limits caused a petition for annexation (the "Petition") to be filed with the City, together with an accurate and recordable map, prepared by a licensed surveyor, of the area proposed for annexation;
- B. The Council adopted the Petition for further consideration;
- C. On or about July 11, 2023, the City Council received notice of certification (the "Certification") from the City Recorder certifying that the Petition meets the requirements of state law;
- D. The City Council caused Notice of Certification of Annexation Petition to be published in the Millard County Chronicle-Progress, a newspaper of general circulation, on August 9, 2023, August 16, 2023, and August 23, 2023; to be timely posted on the Utah Public Notice Website as required by Utah Code Ann. § 10-2-406 and other applicable law;
- E. No timely protests were filed in accordance with Utah Code Ann. § 10-2-407;
- F. Pursuant to Utah Code Ann. § 10-2-407, the City Council caused a notice of a public hearing in the Millard County Chronicle Progress, a newspaper of general circulation, on February 3, 2016, and to be timely posted on the Utah Public Notice Website;
- G. Pursuant to Utah Code Ann. § 10-2-407, on September 20, 2023, the City Council held the required public hearing regarding the proposed annexation;
- H. After receiving public comment and careful consideration, the Council has determined that it is in the best interest for the health, safety and welfare of the City and its residents to annex the Property and to grant the Petition.
- I. The City Council finds this ordinance to be in the best interest of the public health,

safety and welfare of Delta City.

NOW, THEREFORE, BE IT ORDAINED by the City Council of the City of Delta, Utah:

Section 1. <u>Annexation of the Property</u>. Pursuant to Utah Code Ann. § 10-2-407(3)(b) and § 10-2-408, the real property described on the map ("Exhibit A"), and more specifically described as follows is hereby annexed to Delta City and the corporate limits of the City are hereby extended accordingly:

Beginning at the Northeast One-Sixteenth Corner of Section 5, Township 17 South, Range 6 West, Salt Lake Base and Meridian; and running thence North 00°40'23" East 40.27 feet to the southerly boundary line of Parcel No. DO-3847-2; thence North 89°38'59" East 660.83 feet along said southerly boundary line to the westerly boundary line of Parcel No. DO-3847-1; thence South 00°36'14" West 40.27 feet along said westerly boundary line to northerly boundary line of Parcel No. DO-3848-1; thence North 89°38'59" East 408.24 feet along said northerly boundary line to the existing Delta City Limit Line, said point also being on the easterly right-of-way line of State Highway 6; thence South 48°29'38" West 3,232.51 feet along said easterly right-of-way line to the quarter section line; thence North 00°48'30" East 135.23 feet along said quarter section line to the westerly right-of-way line of said State Highway 6; thence North 48°29'38" East 1,789.16 feet along said westerly right-of-way line to the southeast corner of Parcel No. DO-3848-2; thence North 00°41'48" East 814.81 feet along the easterly boundary line of Parcel Nos. DO-3848-2 and DO-3484-1 to the point of beginning.

containing 713,182 Square Feet or 16.372 Acres

- Section 2. <u>Notices and Filling</u>. The City shall provide all required noticed and make all required filings concerning this annexation, including, without limitation, those required by Utah Code Ann. § 10-2-425.
- Section 3. Zoning. All of the area being annexed shall be and is hereby classified and zoned as H-C (Highway Commercial)
- Section 4. <u>Effective Date</u>. This ordinance shall become effective upon publication.
- Section 5. <u>Action of Officers</u>. All actions of the officers, agents and employees of the City are in conformity with the purpose and intent of this Ordinance, whether taken before or after the adoption hereof, are hereby ratified, confirmed and approved.

- Section 6. <u>Publication</u>. This ordinance, or a summary thereof, is ordered published in the Millard County Chronicle-Progress, a newspaper having general circulation within the city of Delta, Utah.
- Section 7. <u>Severability</u>. In the event that any provision of this ordinance less than the entire ordinance is held invalid by a court of competent jurisdiction, this ordinance shall be deemed severable and such finding of invalidity shall not affect the remaining portions of this ordinance.
- Section 8. <u>Repeal of Conflicting Ordinances</u>. To the extent that any ordinances, resolutions or policies of the City of Delta conflict with the provisions of this ordinance, it is hereby amended to be in accordance with the provisions hereof.

PASSED AND ADOPTED by the City Council of the City of Delta, State of Utah on the 20th day of September, 2023, by the following Vote:

	Aye	Nay	Abstain	Absent
Robert W. Banks	11		ST	_X_
Kiley J. Chase	X	2	19	.
Brett C. Bunker	X	W	r (1 2
Nicholas W. Killpack	X	X 	S 	e
Betty Jo Western		×	8 	<u>19</u>

**	CITY OF DELLA	
NO NO	elta City	名画の神子
	SATE OF UTAH	

JOHN WESLEY NILES

MAYOR

SHERRI WESTBROOK

CITY RECORDER

7		